
Alcohol-Free Zones

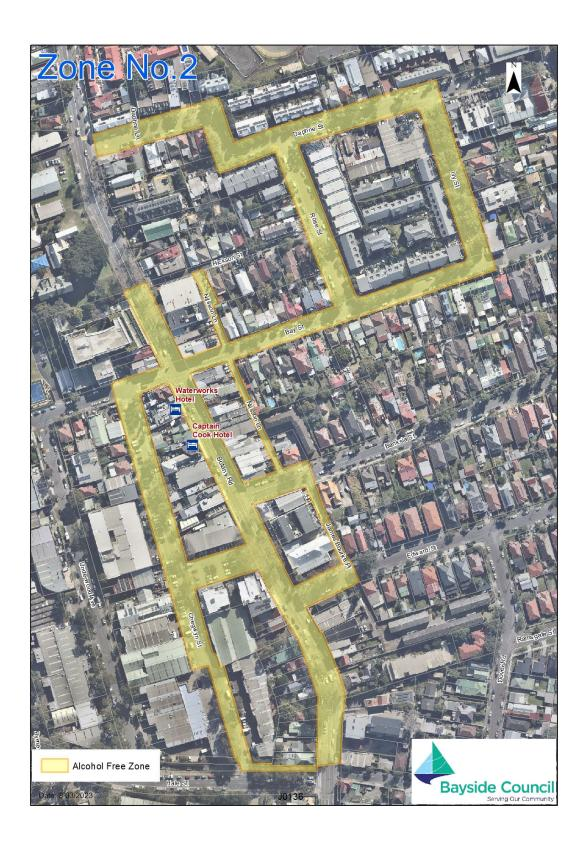
Alcohol Free Zone	Establishment date	Streets	Due for renewal
Zone No. 1 Public Roads in the vicinity of the Lakes Hotel, Rosebery:	Established: 2004 Current Period: 2018-2022	 Macquarie Street (East side). Gardeners Road (South side between Macquarie and Maloney). Maloney Street (West side between Gardeners Road and Want Street). Want Street (North side between Macquarie Street and Maloney Street). 	Due for renewal in 2022
T1: : (1)	1 1 41 4		·-

This zone is the block that surrounds the licenced premises Lakes Hotel



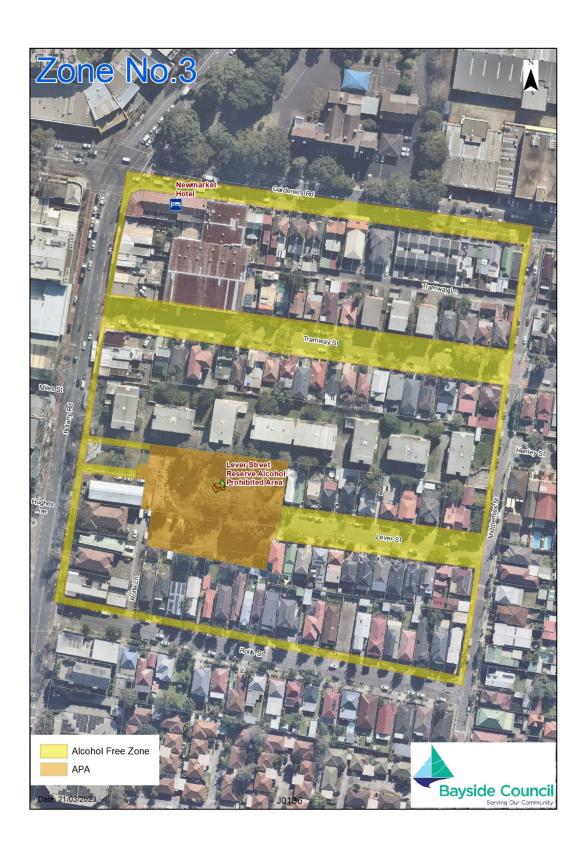
Alcohol Free Zone	Establishment date	Streets	Due for renewal
Zone No. 2 Public Roads in the vicinity of the Captain Cook Hotel and the Waterworks Hotel, Botany	Established: 2005 Current Period: 2018-2022	 Botany Road (between Hickson Street and Hale Street) Chegwyn Street Bay Street: (between Ivy Street and Chegwyn Street) Hale Street (North side between Botany Road and Chegwyn Street) The Botany Public Car Park Banksia Street (between Botany Road and James Bourke Place) Edward Street (between Botany Road and James Bourke Place) James Bourke Place Nilsson Lane Rose Street Ivy Street Daphne Street (between Botany Road and Ivy Street) 	Due for renewal in 2022

Two licenced premises are situated in the middle of this zone – Waterworks Hotel and Captain Cook Hotel.



Zone No. 3 Established: • Botany Road (East side) Due for renewal in Public Roads in the vicinity of the vicinit	Alcohol Free Zone	Establishment date	Streets	Due for renewal
the Newmarket Hotel, Rosebery 2018-2022 Middlemiss Street (West side) Gardeners Road (South side) Tramway Street Lever Street	Public Roads in the vicinity of the Newmarket	2010. Current Period:	 Rolfe Street (North side) Middlemiss Street (West side) Gardeners Road (South side) Tramway Street 	

One licenced premises is situated on the corner of this zone – Newmarket Hotel.



Alcohol Free Zone	Establishment date	Streets	Due for renewal
Zone No. 4 Public Roads adjacent to Sir Joseph Banks Park, Botany	Established: 2014. Current Period: 2018-2022	 Tupia Street (between Anniversary Street and Sir Joseph Banks Park) Anniversary Street Waratah Road (between Anniversary Street and Sir Joseph Banks Park) Fremlin Street (between Anniversary Street and Sir Joseph Banks Park) 	Due for renewal in 2022

One licenced premises, Sir Joseph Banks Hotel 1354 Botany Road, Botany corner of Waratah Road is located approximately 100 metres north of Anniversary Street and the immediate streets around the licenced premises are not included in the zone.



Alcohol Free Zone	Establishment date	Streets	Due for renewal
Zone No. 5 Public Roads adjacent to Lionel Bowen Park, Mascot	Established: 2013. Current Period: 2015-2019 There is only one AFZ sign located within this zone.	Coward StreetOliver StreetForster Street	Due for renewal in 2019

The streets in this zone border Mascot Oval and Lionel Bowen Reserve. Lionel Bowen Reserve is an Alcohol Prohibited Area.

The licenced premises and/or bottle shops located in the vicinity of this zone;

Newmarket Hotel, corner of Botany Road & Gardeners Road, Mascot
Biggles Bar & Grill, Bourke Road, Mascot
Tennyson Hotel, Botany Road, Mascot
Mascot IGA Xpress Plus Liquor, Bourke Street, Mascot
BWS Mascot, Church Avenue, Mascot

835 metres
945 metres
740 metres
670 metres



Park, Mascot AFZ signs located within this zone.	ing Street utherland Street	Due for renewal in 2019

Mascot Liquor 1153 Botany Road, Mascot is located approximately 470 metres from L'Estrange Park.



Alcohol Free Zone	Establishment date	Streets	Due for renewal
Zone No. 7 Public Roads in the vicinity of Mascot Memorial Park, Mascot	Established: 2013. Current Period: 2015-2019 There are no AFZ signs located within this zone.	Botany RoadCoward StreetAloha Street	Due for renewal in 2019
Mascot IGA Xp	1 km		

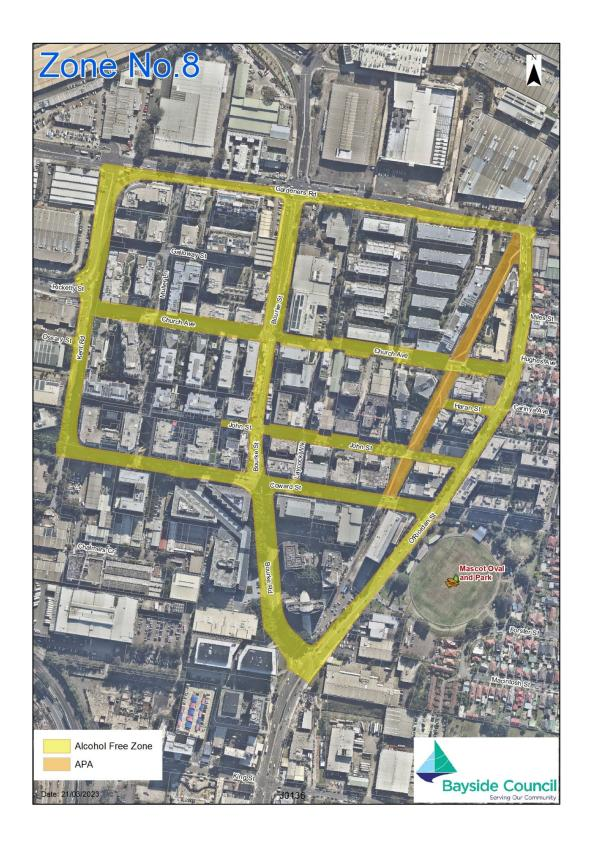


Alcohol Free Zone	Establishment date	Streets	Due for renewal
Zone No. 8 Public Roads in the vicinity of Mascot Railway Station and Mascot Precinct	Established: 2016 Current Period: 2017 – 2021	 O'Riordan Street Gardeners Road Kent Road Bourke Street Coward Street Bourke Road Church Avenue Haran Street John Street Laycock Street 	Due for renewal in 2021

The signs located in this area are the old Botany Council signs and will need full replacement.

The licenced premises and/or bottle shops located within this zone;

Mascot IGA Xpress Plus Liquor, Bourke Street, Mascot BWS Mascot, Church Avenue, Mascot Biggles Bar & Grill, Bourke Road, Mascot



Alcohol Free Zone	Establishment date	Streets	Due for renewal
Zone No. 9 Public Roads in the vicinity of Kogarah Railway Station, Station Street, Kogarah & Robertson Street Reserve	Proposal to establish a new AFZ received February, 2023	 Station Street Victoria Way (walkway) Paine Street Roberston Street 	Proposal to establish a new AFZ

This proposed zone is on the northern side of Kogarah Railway Station. Kogarah Town centre is located above the Kogarah Railway Station. There is one licenced premises, Kogarah Tavern located in the Kogarah Town Centre on the ground floor near the intersection of Railway Pde and Montgomery Street, Kogarah (on the southern side - Georges River Council area). There is one bottle shop location in the Kogarah Town Centre on the first floor. There are two other licenced premises (on the southern side - Georges River Council area) that are located near the Kogarah Railway Station - Kogarah Hotel on Railway Parade that also has a bottle shop and The Bank Tavern in Belgrave Street.

